







Viewpoint 12 from PROW Lyminster and Crossbush 2207-1 looking west toward site (continued) Representative viewpoint photograph. To be viewed at a comfortable arm's length and printed at A1

ENVIRONMENTAL STATEMENT



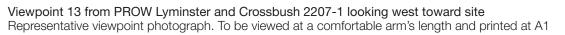
Figure 12.29 (continued)
Representative viewpoint 12 PROW north of Lyminster













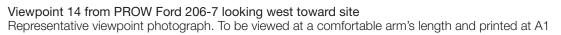












Representative viewpoint 14 River Arun





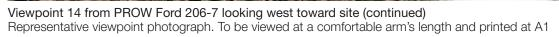


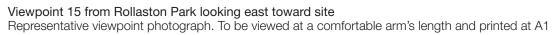
Figure 12.31 (continued) Representative viewpoint 14 River Arun











ENVIRONMENTAL STATEMENT



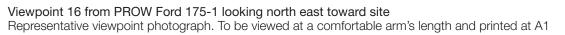












ENVIRONMENTAL STATEMENT











Camera: EOS 6D Image scaling: Monocular Direction of view: Northeast Lens: 50mm (Canon EF) AOD level: 4.34m AOD Camera height: 1.5m AGL Vertical field of view: Northeast Vertical field of view: 180° x 27° Date: 15/01/21 Time: 14:28 Vertical field of view: Northeast Vertical field of view: 180° x 27° OS ref: 497979.036/100841.316 Projection Cylindrical











Viewpoint 17 from PROW Middleton-On-Sea 2997-1 looking north east toward site (continued)
Representative viewpoint photograph. To be viewed at a comfortable arm's length and printed at A1



Figure 12.34 (continued)
Representative viewpoint 17 North edge of Middleton-on-Sea