

View 1: From Fontwell Avenue, looking east



Zoom-in Extract, Recommended Viewing Distance at A3: 300mm

Focal Length: 50mm

Viewpoint Location (BNG Ref.): 587022, 0.655217

Camera Type: Canon EOS 6D Mark II

Viewpoint Elevation (AOD): 12m

Distance to the Site Boundary: 10m

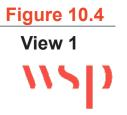
Project Number: 70060779

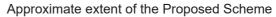
Sheet Size: A3

Project: A29 Phase 1 Client: West Sussex County Council

Photography Date & Time: 25/02/2020, 11:59

Document Date: May 2020







View 2: From Eastergate Lane, looking south



Zoom-in Extract, Recommended Viewing Distance at A3: 300mm

Focal Length: 50mm

Viewpoint Location (BNG Ref.): 631028, 145102

Camera Type: Canon EOS 6D Mark II

Viewpoint Elevation (AOD): 109.60m

Distance to the Site Boundary:

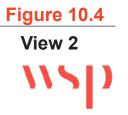
Project Number: 70060779

Sheet Size: A3

Project: A29 Phase 1 Client: West Sussex County Council

Photography Date & Time: 24/01/2020, 11:02

Document Date: May 2020





View 3: From Public Right of Way 318, looking south



Zoom-in Extract, Recommended Viewing Distance at A3: 300mm

Focal Length: 50mm

Viewpoint Location (BNG Ref.): 630862, 144950

Camera Type: Canon EOS 6D Mark II

Viewpoint Elevation (AOD): 106.60m

Distance to the Site Boundary:

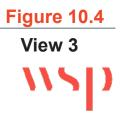
Project Number: 70060779

Sheet Size: A3

Project: A29 Phase 1 Client: West Sussex County Council Document Date: May 2020

Photography Date & Time: 24/01/2020, 11:20







View 4: From Downview Road, looking west



Zoom-in Extract, Recommended Viewing Distance at A3: 300mm

Focal Length: 50mm

Viewpoint Location (BNG Ref.): 630981, 144794

Camera Type: Canon EOS 6D Mark II

Viewpoint Elevation (AOD): 106.60m

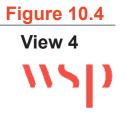
Distance to the Site Boundary:

Project Number: 70060779

Photography Date & Time: 24/01/2020, 11:35

Sheet Size: A3

Project: A29 Phase 1 Client: West Sussex County Council Document Date: May 2020







Zoom-in Extract, Recommended Viewing Distance at A3: 300mm

Focal Length: 50mm

Viewpoint Location (BNG Ref.): 630835, 144931

Camera Type: Canon EOS 6D Mark II

Viewpoint Elevation (AOD): 112.70m

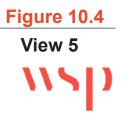
Distance to the Site Boundary:

Project Number: 70060779

Sheet Size: A3

Project: A29 Phase 1 Client: West Sussex County Council Document Date: May 2020

Photography Date & Time: 24/01/2020, 12:24





View 6: From Barnham Road, looking north-west



Zoom-in Extract, Recommended Viewing Distance at A3: 300mm

Focal Length: 50mm

Viewpoint Location (BNG Ref.): 630569, 144730

Camera Type: Canon EOS 6D Mark II

Viewpoint Elevation (AOD): 116.10m

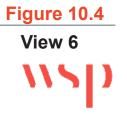
Project Number: 70060779

Sheet Size: A3

Project: A29 Phase 1 Client: West Sussex County Council Document Date: May 2020

Distance to the Site Boundary:

Photography Date & Time: 24/01/2020, 12:12





View 7: From Public Right of Way 318, looking north-east



Zoom-in Extract, Recommended Viewing Distance at A3: 300mm

Focal Length: 50mm

Viewpoint Location (BNG Ref.): 630113, 144653

Camera Type: Canon EOS 6D Mark II

Viewpoint Elevation (AOD): 125m

Distance to the Site Boundary:

Project Number: 70060779

Sheet Size: A3

Project: A29 Phase 1 Client: West Sussex County Council Document Date: May 2020

Photography Date & Time: 24/01/2020, 13:10

