# Appendix B.2

WEST SUSSEX COUNTY COUNCIL (LEAD LOCAL FLOOD AUTHORITY) AND ARUN DISTRICT COUNCIL



**Subject:** RE: A29 realignment Phase 1 - Historic Flooding and Unlicensed Abstraction Data

,

Just add to 's comments and mentioning some known flooding in the vicinity;

- 1. Chantry Mead there is no flooding but issues with the construction of the suds system. This is almost resolved. Prior to the development there was flooding on the site in 1993/94.
- 2. As Kevin says, the surface water flood map pretty much replicates most potential/known flooding locations. An example; Highway outside Follyfoot Farm on Fontwell Avenue flooded in 1993/94.
- 3. Groundwater in Murrells Gardens/Chantry Mead has been know to peak at around 150mm to 300mm below ground level.
- 4. Historic flooding at junction of Wandleys Lane/Fontwell Avenue (highway and possibly properties) numerous occasions likely to be due to the Portsmouth borehole going artesian.
- 5. Flooding outside Hill View, Eastergate Lane in 2010 details unknown

Regards

Principal Engineer (Drainage)



From: @westsussex.gov.uk>

Sent: 30 April 2020 11:51

To: @wsp.com>
Cc: @westsussex.gov.uk>; P @arun.gov.uk

Subject: RE: A29 realignment Phase 1 - Historic Flooding and Unlicensed Abstraction Data

The actual area that the A29 Phase 1 realignment will be built over is currently agricultural land, therefore we have no knowledge of historic flooding for this location. We are aware, based on the current ground water monitoring, that the ground water adjacent to 'Murrell Gardens and Chantry Mead is generally high during the winter months. As you said in your email we are aware of historic flooding in the surrounding area, much of which follows the 'surface water flood mapping' flow routes as shown on the attached plan.

I have attached a plan showing the existing Portsmouth Water pumping stations which at times of elevated groundwater have gone artesian, winter 2013/14 being the most recent example I believe. Then the water followed the 'surface water flood mapping' flow routes i.e. south down the A29 and south down Northfield Lane.

We do not hold any records of unlicensed private water abstractions.

Regards,

Flood Risk Management – Team Leader

Highways, Transport and Planning Place Services West Sussex County Council

& CALL ₽IM ⊠EMAIL

Location: Western Area Office, Drayton Lane, Nr. Chichester, West Sussex. PO20 2AJ

**E-mail:** @westsussex.gov.uk

Report a problem with a road or pavement or raise a highways related enquiry

Follow us at <a href="mailto:own.organical.com">OWSHighways</a>

From: a@wsp.com

**Sent:** 29 April 2020 19:40

To:

Cc:

Subject: A29 realignment Phase 1 - Historic Flooding and Unlicensed Abstraction Data

Dear all,

I am writing to you in relation to the A29 realignment Phase 1.

WSP is undertaking a Flood Risk Assessment and an Environmental Impact Assessment for this scheme and we would like to request relevant flood risk data as well as records of unlicensed water abstraction.

Please could the WSCC (LLFA) and Arun District Council provide us with the following:

- Updated historic flood records near the scheme, including groundwater flooding in the area. In previous correspondence with Arun District Council, dated March 2018, we are been informed of flooding in Chantry Mead (north of the proposed roundabout with Barnham Road) please could you confirm;
- Whether you hold any records of unlicensed private water abstractions (surface water and groundwater). Licensed abstraction records are held by the Environment Agency, and represent abstractions over 20,000m3;
- Any other relevant flood risk information.

Please find attached a highways layout of the scheme which might be subject to further detailed design and boundary agreements.

Feel free to contact myself on the number below with any questions.

Kind regards,

Engineer - Water Specialisms



Mountbatten House, Basing View Basingstoke, Hampshire RG21 4HJ

### wsp.com

### Confidential

This message, including any document or file attached, is intended only for the addressee and may contain privileged and/or confidential information. Any other person is strictly prohibited from reading, using, disclosing or copying this message. If you have received this message in error, please notify the sender and delete the message. Thank you.

WSP UK Limited, a limited company registered in England & Wales with registered number 01383511. Registered office: WSP House, 70 Chancery Lane, London, WC2A 1AF.

NOTICE: This communication and any attachments ("this message") may contain information which is privileged, confidential, proprietary or otherwise subject to restricted disclosure under applicable law. This message is for the sole use of the intended recipient(s). Any unauthorized use, disclosure, viewing, copying, alteration, dissemination or distribution of, or reliance on, this message is strictly prohibited. If you have received this message in error, or you are not an authorized or intended recipient, please notify the sender immediately by replying to this message, delete this message and all copies from your e-mail system and destroy any printed copies.

-I AEmHhHzdJzBITWfa4Hqs7pbKI

### LEGAL DISCLAIMER

This email and any attachments are confidential and intended solely for the persons addressed. If it has come to you in error please reply to advise us but you should not read it, copy it, show it to anyone else nor make any other use of its content. West Sussex County Council takes steps to ensure emails and attachments are virus-free but you should carry out your own checks before opening any attachment.

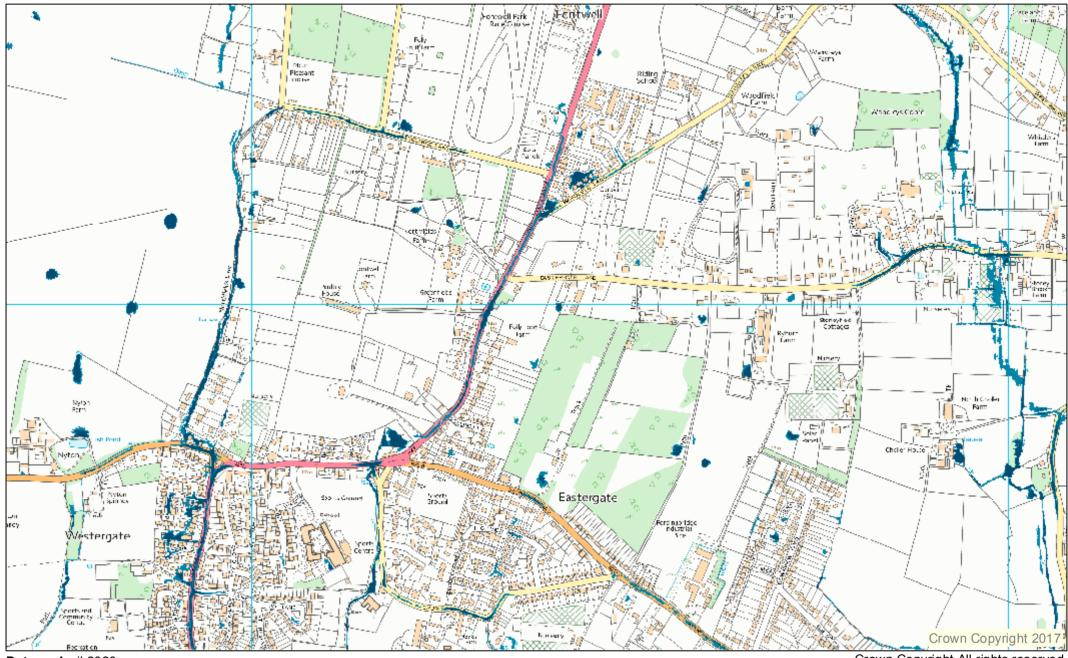
### http://www.arun.gov.uk

DX 57406 Littlehampton

You can view Arun District Council's Privacy Policy from https://www.arun.gov.uk/privacy-policy

Important Notice This e-mail is intended exclusively for the addressee and may contain information that is confidential and/or privileged. If you are not the intended recipient (or authorised to receive it for the addressee), please notify the sender and delete the e-mail immediately; using, copying, or disclosing it to anyone else, is strictly prohibited and may be unlawful. Any views, opinions or options presented are solely those of the author and do not necessarily represent those of Arun District Council. The information in this e-mail may be subject to public disclosure under the Freedom of Information Act 2000, therefore we cannot guarantee that we will not provide the whole or part of this e-mail to a third party. The Council reserves the right to monitor e-mails in accordance with relevant legislation. Whilst outgoing e-mails are checked for viruses, we cannot guarantee this e-mail is virus-free or has not been intercepted or changed and we do not accept liability for any damage caused. Any reference to "e-mail" in this disclaimer includes any attachments.

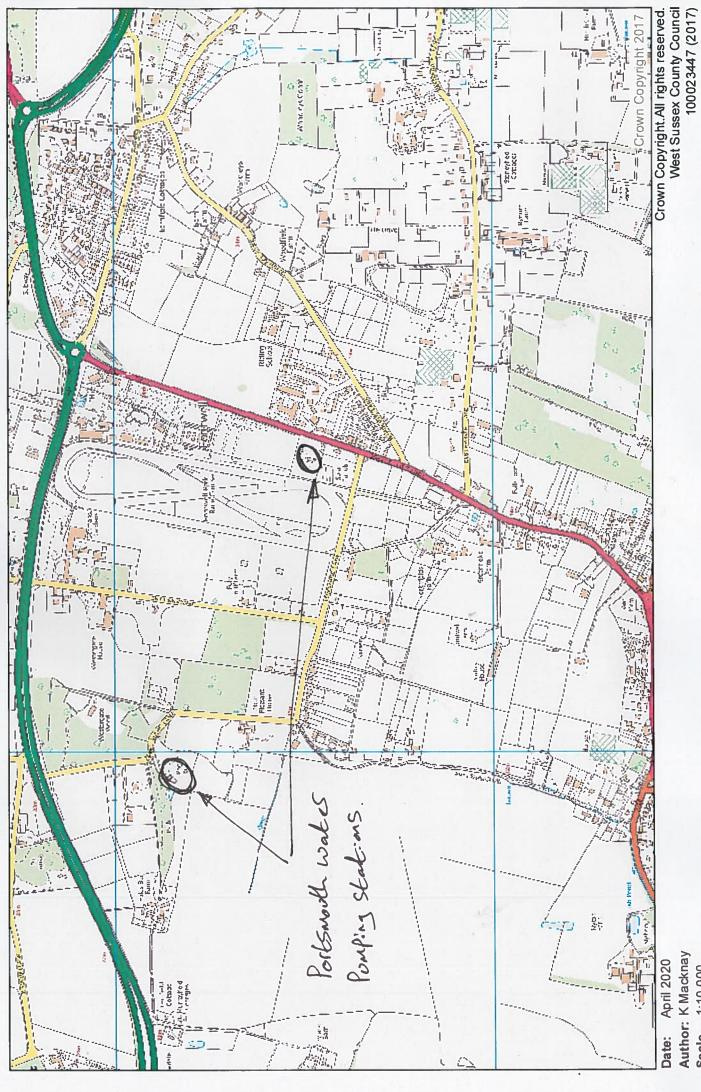
# **Surface Water Flood Risk Areas**



Date: April 2020
Author: K Macknay
Scale 1:10,000
Map Notes:

Crown Copyright.All rights reserved. West Sussex County Council 100023447 (2017)

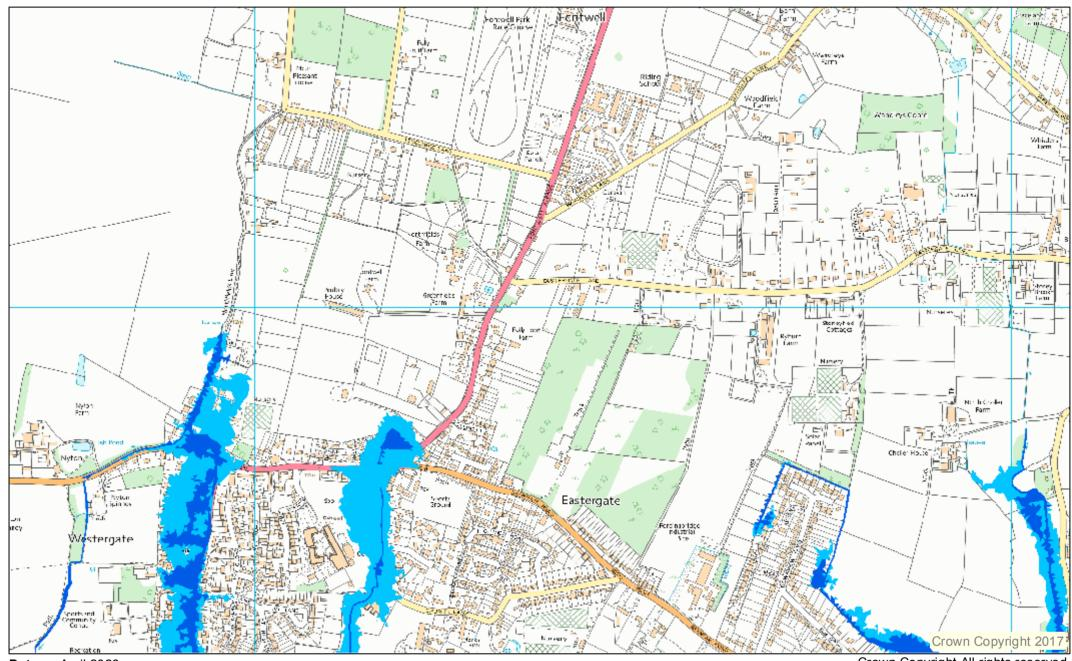
# Portsmouth Water Pumping Stations



Author: K Macknay April 2020 1:10,000 Scale Date:

Map Notes:

## EA Flood Zones 2 and 3



Date: April 2020
Author: K Macknay
Scale 1:10,000
Map Notes:

Crown Copyright.All rights reserved. West Sussex County Council 100023447 (2017)