




St Mary the Virgin Church





Viewpoint 21 from A259 looking east toward site Representative viewpoint photograph. To be viewed at a comfortable arm's length and printed at A1

STATEMENT

Figure 12.36 Representative viewpoint 21 A259 near Bognor Regis



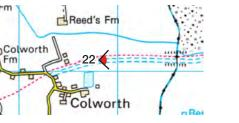







Public right of way Oving 200-3 Approximate extent of site

Viewpoint 22 from PROW Oving 200-3
Representative viewpoint photograph. To be viewed at a comfortable arm's length and printed at A1





Polytunnels in Colworth Manor Farm




Viewpoint 23 from layby on Drayton Lane/ B2144 looking east toward site Representative viewpoint photograph. To be viewed at a comfortable arm's length and printed at A1

STATEMENT

FORD ENERGY RECOVERY FACILITY AND WASTE SORTING AND TRANSFER FACILITY, FORD CIRCULAR TECHNOLOGY PARK

Figure 12.38
Representative viewpoint 23 Drayton Lane east of Chichester

Approximate extent of site





Viewpoint 24 from PROW Yapton 359-2 looking south east toward site
Representative viewpoint photograph. To be viewed at a comfortable arm's length and printed at A1

















Viewpoint 25 from Church Lane looking north west toward site Representative viewpoint photograph. To be viewed at a comfortable arm's length and printed at A1


Environmental Statement



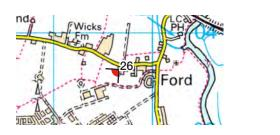








Viewpoint 26 from Ford Lane looking south toward site Representative viewpoint photograph. To be viewed at a comfortable arm's length and printed at A1







Viewpoint 27 from PROW Ford 365-4 looking south toward site
Representative viewpoint photograph. To be viewed at a comfortable arm's length and printed at A1

FORD ENERGY RECOVERY FACILITY AND WASTE SORTING AND TRANSFER FACILITY, FORD CIRCULAR TECHNOLOGY PARK







STATEMENT



Viewpoint 28 from PROW Arundel 361-2 looking south toward site Representative viewpoint photograph. To be viewed at a comfortable arm's length and printed at A1

Environmental Statement





Figure 12.43
Representative viewpoint 28 Tortington, PROW











Viewpoint 29 from London Road, Arundel, looking south toward site Representative viewpoint photograph. To be viewed at a comfortable arm's length and printed at A1



Cathedral centre









Viewpoint 30 from PROW South Stoke 2269-8 looking south toward site Representative viewpoint photograph. To be viewed at a comfortable arm's length and printed at A1

